A Community Conversation about the future of Broad Street

MARCH 11, 2017

CITY OF PROVIDENCE

DEPARTMENT OF PLANNING AND DEVELOPMENT

MAYOR JORGE O. ELORZA

BONNIE NICKERSON, AICP, DIRECTOR



- Welcome
- Presentation
 - Southside context and demographics
 - ► Planning and development: How it works
 - ► Past plans and their accomplishments, upcoming investments
- Small Group Discussions
 - ➤ Your vision for Broad Street
 - ► Your ideas for redeveloping the Saint Joseph's campus
 - Other ideas and concerns related to Broad Street
- Report-Back
- Next Steps

- ▶ Welcome
- Presentation
 - Southside context and demographics
 - ► Planning and development: How it works
 - ► Past plans and their accomplishments, upcoming investments
- Small Group Discussions
 - ➤ Your vision for Broad Street
 - ► Your ideas for redeveloping the Saint Joseph's campus
 - Other ideas and concerns related to Broad Street
- Report-Back
- Next Steps

A Community Conversation about the future of Broad Street

MARCH 11, 2017

CITY OF PROVIDENCE

DEPARTMENT OF PLANNING AND DEVELOPMENT

MAYOR JORGE O. ELORZA

BONNIE NICKERSON, AICP, DIRECTOR



- Welcome
- Presentation
 - Southside context and demographics
 - ► Planning and development: How it works
 - ▶ Past plans and their accomplishments, upcoming investments
- Small Group Discussions
 - ➤ Your vision for Broad Street
 - ► Your ideas for redeveloping the Saint Joseph's campus
 - Other ideas and concerns related to Broad Street
- Report-Back
- Next Steps



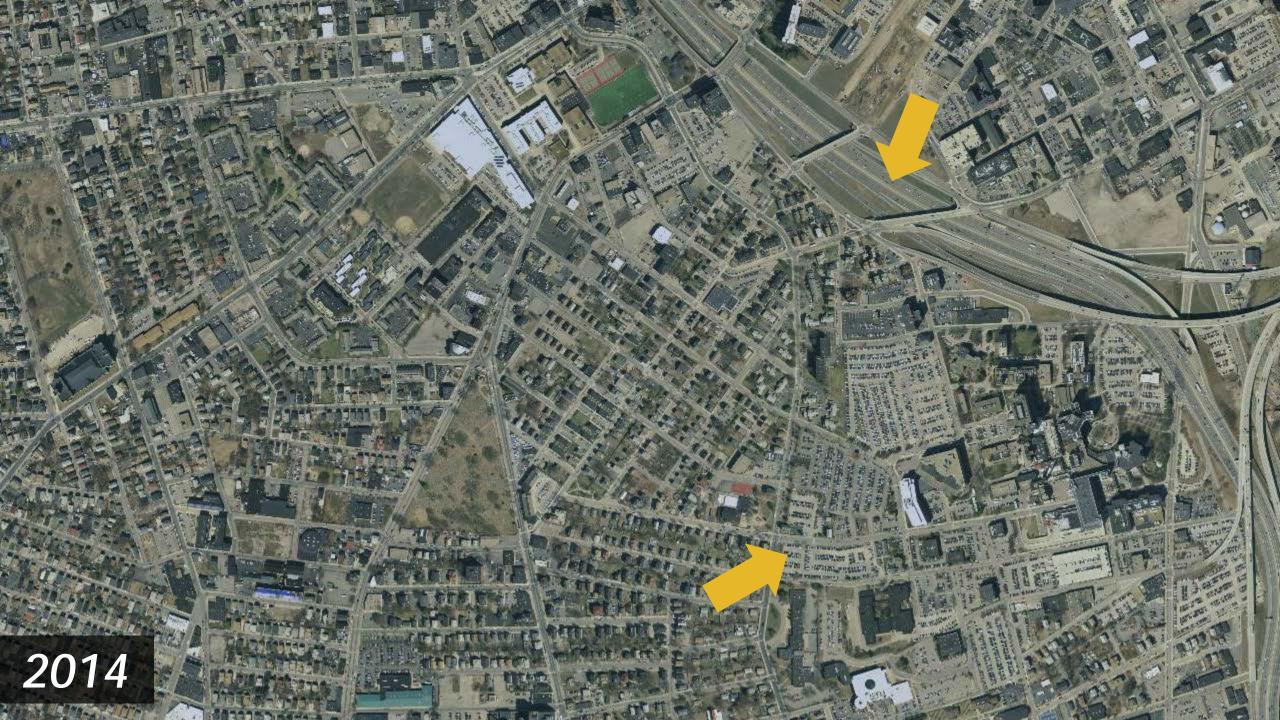








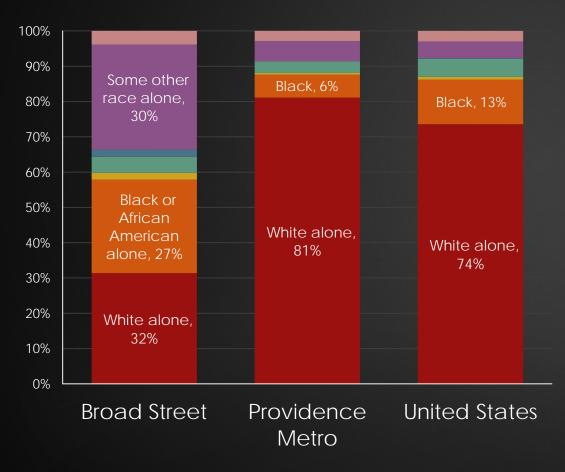




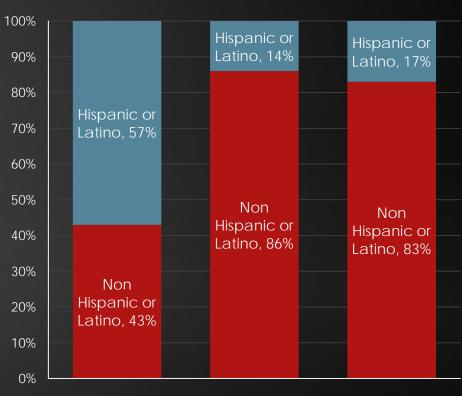


Broad Street: Diversity

Race



Ethnicity

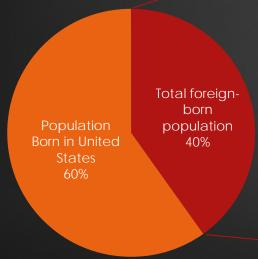


Broad Street Providence United States
Metro

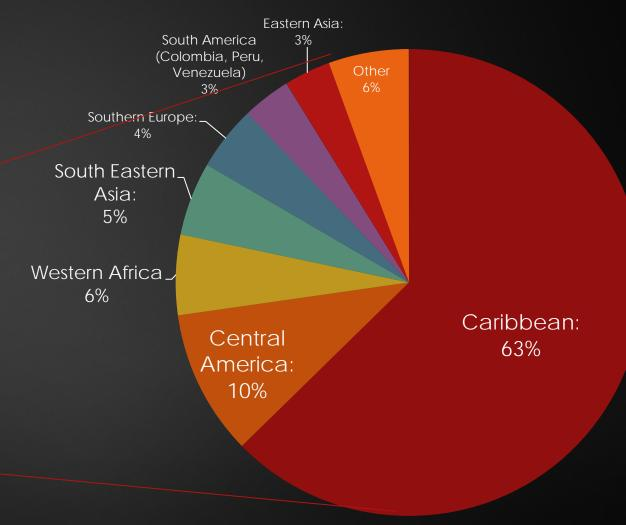
Broad Street: Diversity

40% of the population is foreign-born

60% of households are multilingual



Foreign-Born Population (Broad Street)



Place of Origin for Foreign-Born Population

Broad Street: Income Statistics



34% of people live in poverty (compared to 14% in metro Providence, and 16% nationwide)

Median household income is ~50% less than metro Providence average

Broad Street: Transportation Statistics



25% of households do not have a car

40% of working residents do not commute to work alone in a car

2X as many people carpool, take public transit, walk, and bike

Broad Street: Transportation Statistics

Broad Street experienced the **highest number of crashes** involving people walking or riding a bicycle out of any corridor in Providence (2009 – 2015).



crashes resulted in a fatal or serious injury to someone walking or riding a bike (2009-2015)

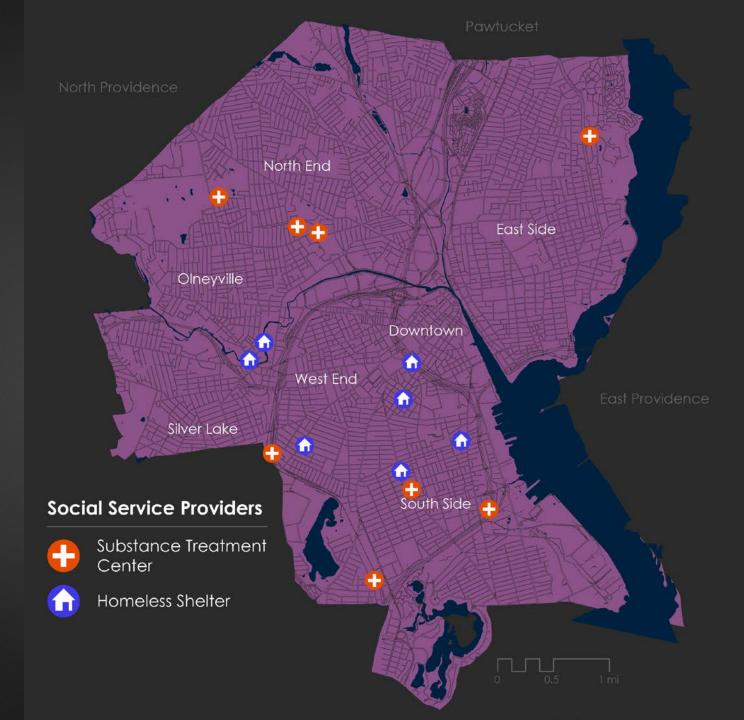
Schools

>5,000 elementary, middle school, and high school students at schools along Broad Street between Downtown and Roger Williams Park



Services

- The Southside has the highest concentration of homeless services locations in Providence.
- Of the 7 shelters for individuals in Rhode Island, 4 are located in the South Providence.



Source:

Elmwood/Southside Crimewatch, Elmwood Neighborhood Assoc., South Providence Neighborhood Assoc.

- Welcome
- Presentation
 - Southside metrics and indicators
 - ▶ Planning and development: How it works
 - ► Past plans and their accomplishments, upcoming investments
- Small Group Discussions
 - ➤ Your vision for Broad Street
 - ► Your ideas for redeveloping the Saint Joseph's campus
 - Other ideas and concerns related to Broad Street
- Report-Back
- Next Steps

How Planning Works

Comprehensive Plan – establishes citywide plans and policies (2014)



Neighborhood Plans, Special Area Plans, Other Planning Studies



Zoning Ordinance and Zoning Map – tools of implementation

What is Zoning?

- Shapes the physical environment you experience every day
- Controls density, height, placement of buildings
- Protects against incompatible uses
- Establishes clear standards for the development process
- Determines what building uses are allowed where
 - Residential, Commercial/Mixed-Use, Institutional, Industrial, Parks/Open Space

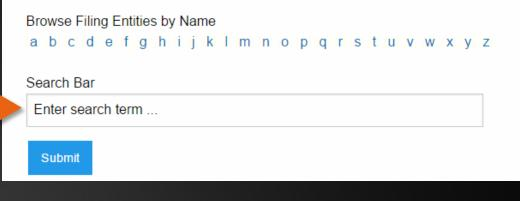


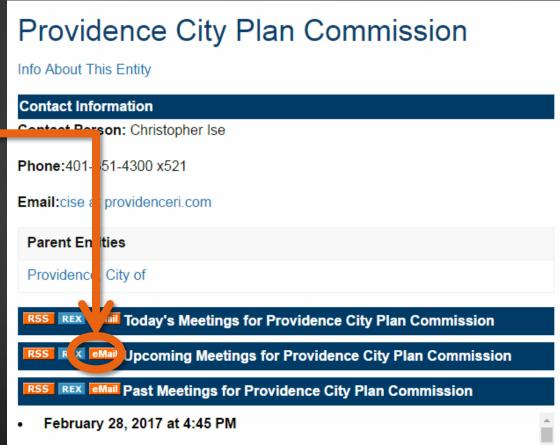
Development Review Process

- Volunteer boards city residents
 - City Plan Commission (large redevelopment projects)
 - ► Zoning Board of Review (variances)
 - ▶ Historic District Commission Review
 - ► Downtown Design Review Committee
- Public notice requirements and public input and comment periods at various points during development

How to Engage

- Attend and comment at City Plan Commission meetings
 - http://sos.ri.gov/openmeetings/
 - ► Type "Providence City Plan Commission" into search bar
 - Click orange "eMail" button next to "Upcoming Meetings" to receive meeting agendas
- Participate in planning meetings (like this one)
- Get to know your planner liaison, Allen Penniman
 - apenniman@providenceri.gov
 - **401-680-8523**





January 17, 2017 at 4:45 PM

How to Engage

Check the Development Viewer: www.providenceri.com/planning

PLANNING + DEVELOPMENT

Visitor

Business

Resident

CE. RHODE ISLAND



2015 Consolidated Annual Performance Evaluation Report (CAPER)

A draft of the 2015 City of Providence Consolidated Annual Performance and Evaluation Report (CAPER), which reports on the performance of the Community Development Block Grant (CDBG), HOME Investment Partnerships, Housing Opportunities for People with AIDS (HOPWA), and Emergency Solutions Grant Programs is available for public review and comment.



Providence Development Viewer

This online interactive mapping application provides information on development projects underway throughout Providence. Click on a specific project to learn more about it, including an update on the current project status, a brief description, and a link to the staff report.



6-10 Connector Project

Learn more about the City's effort to bring community members and decision-makers together to craft a design proposal for the 6-10 Connector.



NEW Providence Online Mapping Dashboard

Discover a variety of online mapping tools that allow you to find out where your parcel is and what zoning districts apply to it, create radius maps and abutters lists for your project, check the status of recent development projects, look up parks and recreation centers, find out what Ward and District you are in, view flood maps and Enterprise Zones, and more. These viewers work on IOS and Android platforms.

Search ProvidenceRI.com

Student

Planning + Development

About Us

Boards + Commissions

Public Meeting Information

Business + Jobs

Community Development

Fair Housing

Housing Opportunities

Planning

GIS + Maps

Staff Directory

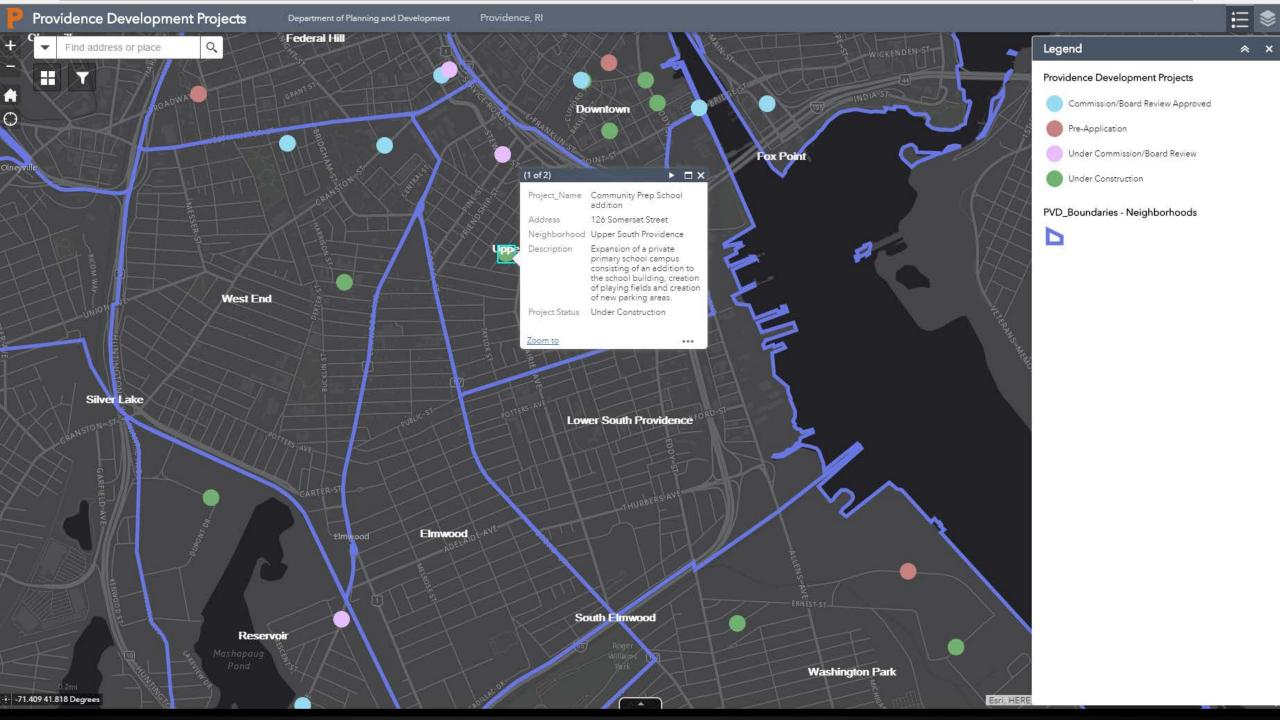


OPEN PVD

JOBS NOW!

Apply for a Board





- Welcome
- Presentation
 - Southside context and demographics
 - ▶ Planning and development: How it works
 - ▶ Past plans and their accomplishments
- Small Group Discussions
 - ▶ Your vision for Broad Street
 - ► Your ideas for redeveloping the Saint Joseph's campus
- Report-Back
- Next Steps

Providence Tomorrow Neighborhood Plan (2009)

- Based on community input from neighborhood charrettes
- Result:
 - ► Influenced new comprehensive plan and zoning ordinance



PROVIDENCE TOMORROW

our city our neighborhoods our future

UPPER SOUTH PROVIDENCE, LOWER SOUTH PROVIDENCE, AND ELMWOOD

David N. Cicilline, Mayor

Department of Planning and Developmen

NEIGHBORHOOD PLAN

Hovelinet 200



Zoning Ordinance

Adopted November 2014

- Revised to encourage walkable, urban development that responds to neighborhood character
- Simplified development review process
- Access the Zoning Ordinance and Map at:
 - Map: https://gis.providenceri.com/city-map/
 - ► Ordinance: https://www.providenceri.com/efile/5782

CITY OF PROVIDENCE ZONING ORDINANCE



CHAPTER 2014-39 NO. 513 ADOPTED NOVEMBER 24, 2014 EFFECTIVE DECEMBER 24, 2014

CONTAINS AMENDMENTS UP TO AND INCLUDING ORDINANCE 2016-18, APPROVED MAY 2, 2016

CDBG and HOME

- ▶ DPD has invested \$44.2 million of HUD funds in the Southside since 2000:
 - Affordable housing
 - ► Community centers
 - Schools
 - Playgrounds
 - Local business renovations
 - Social service providers
 - ▶ Tree planting
 - ▶ Sidewalk repair

Source:

City of Providence Department of Planning and Development, HUD Integrated Disbursement and Information System





HUD Community Challenge Grant

Planning Study- 2010

Conducted transit, land use, and arts and cultural planning studies along Broad Street and four other high-use bus corridors

► Result:

- ► More than \$3.5M invested to create R-Line
- Community-based art at bus shelters



Grace Church Cemetery Fence

Providence Redevelopment Agency invested \$170,000 in fencing



providence river pedestrian bridge DOWNTOWN **FOX POINT** waterfront trinity square der construction) india point park UPPER S PROVIDENCE WEST END HUNTINGTON AVE. **ELMWOOD** LOWER S PROVIDENCE RESERVOIR WASHINGTON PARK **ELMWOOD**

City Walk Study 2014

- Connect neighborhoods
- Make it easier and safer to walk and bike to:
 - Jobs and opportunities in Downtown, schools, Roger Williams Park, India Point Park, merchants and destinations along Broad and Elmwood

Upcoming Initiative

- ► Result:
 - Announcement coming soon!

Broad Street Road Safety Assessment

- Identified safety issues for people walking and riding bikes
- Broad St has highest number of pedestrian and bike crashes citywide
- ► Result:

Upcoming Initiative

Announcement coming soon!



Upcoming Initiative

The Big Jump


2017-2020

- ▶ 1 of 10 U.S. cities selected by People for Bikes
- Focus on South Providence and Jewelry District
- Will work with City and neighborhood leaders in South Providence and Jewelry District to make riding bicycles safer
- Goal: double or triple number of people riding bicycles in South Providence over 3 years



Arts and Cultural Investments

- ► Illuminating Trinity (\$1.3 million)
 - Southlight design/build project
 - Community Innovation Lab
- Sowing Place (\$75,000)
 - ▶ Indoor farmer's market and greenhouse
 - Economic development for local growers
- Broad Street Cultural Tourism (\$4,500)
 - ► Highlight monthly events on Broad
 - Create and promote marketing materials





- ▶ Welcome
- Presentation
- **► Small Group Discussions**
 - ► Your vision for Broad Street
 - ➤ Your ideas for redeveloping the Saint Joseph's campus
 - Other ideas and concerns related to Broad Street
- ▶ Report-Back
- ► Next Steps

Ground rules:

Be respectful.

Be positive.

Stay on topic.

Everyone gets a turn to speak.

All ideas and opinions are valuable.

- ▶ Welcome
- Presentation
- ► Small Group Discussions
 - ► Your vision for Broad Street
 - ➤ Your ideas for redeveloping the Saint Joseph's campus
 - Other ideas and concerns related to Broad Street
- ▶ Report-Back
- ► Next Steps

- ▶ Welcome
- Presentation
- ► Small Group Discussions
 - ► Your vision for Broad Street
 - ➤ Your ideas for redeveloping the Saint Joseph's campus
 - Other ideas and concerns related to Broad Street
- ▶ Report-Back
- ► <u>Next Steps</u>

Next Steps

- Summarize meeting notes and key themes/issues in a report
- ► Future meetings to move forward with key issues

Stay Connected

- ► Facebook and Twitter: @ProvPlanning
- ▶ Web: providenceri.com/planning
 - Download this presentation
 - ► Access the online survey
- ► Your planner liaison:
 - ► Allen Penniman, <u>apenniman@providenceri.gov</u>, 401-680-8523
- Sign up for working group meetings
- Invite us to your meetings!

A Community Conversation about the future of Broad Street

MARCH 11, 2017

CITY OF PROVIDENCE

DEPARTMENT OF PLANNING AND DEVELOPMENT

MAYOR JORGE O. ELORZA

BONNIE NICKERSON, AICP, DIRECTOR

