

PUBLIC MEETING #1

November 28, 2017

There is a documented need for increased safety for people waking and biking in the area




20% of all fatal and serious injury crashes in RI occur in Providence

**BROAD STREET** 

has the highest crash rate in Providence

There is a documented need for increased safety for people waking and biking in the area



walking or biking on Broad Street were involved in a car crash from 2009 and 2015

Many people in South Providence already rely on walking and bicycling to get around



1in 5 households do
not have a car, which is
higher than the
statewide average



40% of the Broad Street
Community residents commute
via transit, walking, biking, or
carpool

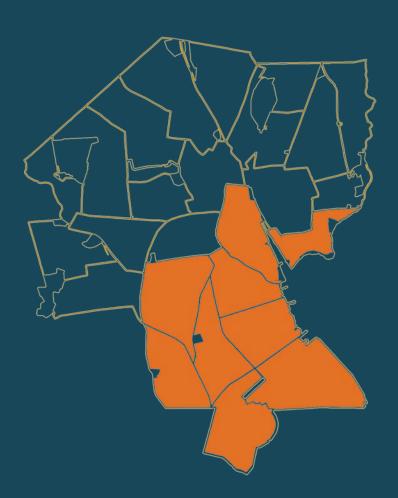
South Providence deserves this investment



Celebrating diversity, clearing trash and litter from the streets, and making a safe and comfortable environment for people walking and riding bicycles have been identified by the community as top priorities



An opportunity to enhance connections between Providence neighborhoods



**FOX POINT** 

DOWNTOWN

JEWLERY DISTRICT

**WEST END** 

UPPER SOUTH PROVIDENCE

LOWER SOUTH PROVIDENCE

**ELMWOOD** 

WASHINGTON PARK

SOUTH ELMWOOD

**RESERVOIR** 





An opportunity to take advantage of available funding and partnerships

#### THE BIG JUMP COMPETITION IS ON: AT **LEAST 92 CITIES INTEND TO APPLY**

August 22, 2016

Michael Andersen, local innovation staff writer

The Main Street of Latino Culture in Providence Will Get a Bike-Walk Upgrade

By Michael Andersen, PlacesForBikes Apr 20, 2017













State of Rhode Island Transportation Improvement Program FFY 2017-2025

Adopted September 8, 2016 Amended January 31, 2017

HODE ISLAND Rhode Island Department of Administration STATEWIDE Division of Planning Statewide Planning Program One Capitol Hill, Providence, RI 02908





An opportunity to expand the positive impacts of current investments in Providence

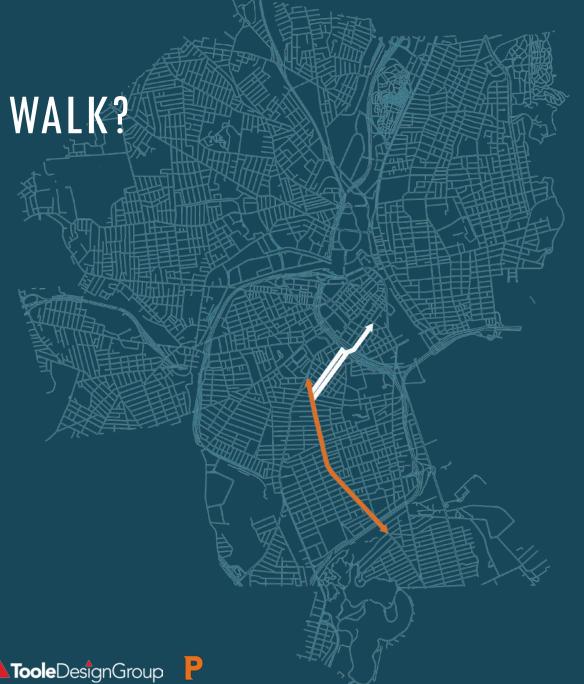








- PHASE I: Clifford Street, Clifford Street Bridge, Pine Street, Friendship Street
- > PHASE II: Broad **Street from Trinity Square to Roger** Williams Park



#### PROJECT TEAM

City of Providence PRO IFCT I FAD PLANNING, Toole Design Group ENGINEERING, AND TRAFFIC McMahon Associates **ANALYSIS TACTICAL** Street Plans Collaborative **URBANISM SPECIALIST GREEN** Horsley Whitten Group **INFRASTRUCTURE PUBLIC ART** DiChiera Consulting **SPECIALIST Bryant Associates** LAND SURVEY





#### PROJECT TIMELINE



2017



2018



2019

**Public Engagement Data Collection** Concept Designs

**Public Engagement** 

**Data Collection** 

Concept Designs

Public Art Plan

**Demonstration** 

**Projects** 

Environmental Due

Diligence

Refine Designs

Phase I

Construction

**Public Engagement** 

**Environmental Due** 

Diligence

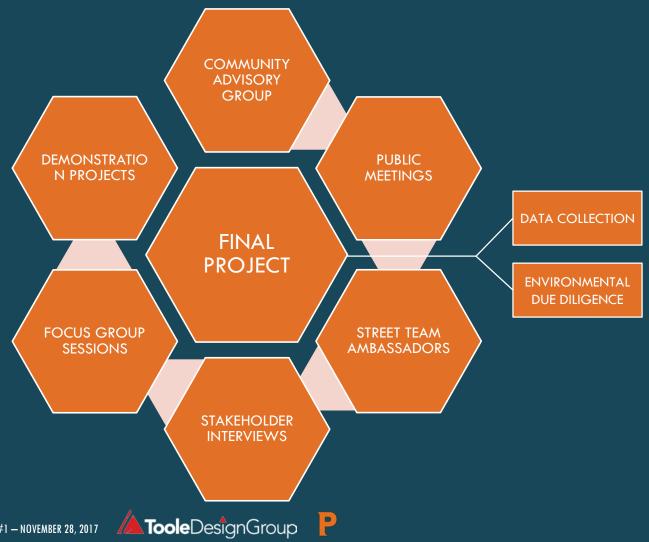
Refine Designs

Phase II

Construction



# A PROJECT BY AND FOR THE COMMUNITY



## STREET TEAMS

- Paid positions for project ambassadors
- Street Team representatives shall serve as community advocates for improving the City Walk project and are encouraged to bring constructive feedback from the community back to the City-led design team
- Bilingual applicants preferred

# WHAT DOES CITY WALK LOOK LIKE?

# WHAT DOES CITY WALK LOOK LIKE? YOU TELL US.

# ACTIVITY: 1-2-4-ALL!



- > I want City Walk to be...?
- Self reflection. Record your answer (2 minutes)
- Pair up in groups of two. Share and discuss your response with a partner (2 minutes)
- Pair up in groups of 4. Share your partner's response with the rest of the group (3 minutes)
- All: Did your group find any overlapping or vastly different responses?







CONTACT US

Alex Ellis
AEllis@providenceri.gov
401.680.8522