

History:

- 2013-2015: NEA Our Town Grant and Downtown Circulator Traffic Improvements
 - Established long-term vision
 - Implemented Phase 1 improvements toward the vision
 - Improved RIPTA bus operations and reduced overall footprint within the Plaza
 - Landscaping
 - New bus shelters

- 2017: Community Input about next steps for GKP
 - Update 2013 vision to reflect new conditions-Downtown Transit Connector, pedestrian safety issues, and Providence Intermodal Transit Center
 - Build off of improvements constructed in 2015





Goals

- Consolidate bus stops and make it easier for transit riders to make connections
- Improve safety for people walking and riding bicycles in and around the Plaza
- Improve vehicle circulation around the Plaza
- Create a vibrant public space where residents, workers, and visitors can gather to enjoy the city

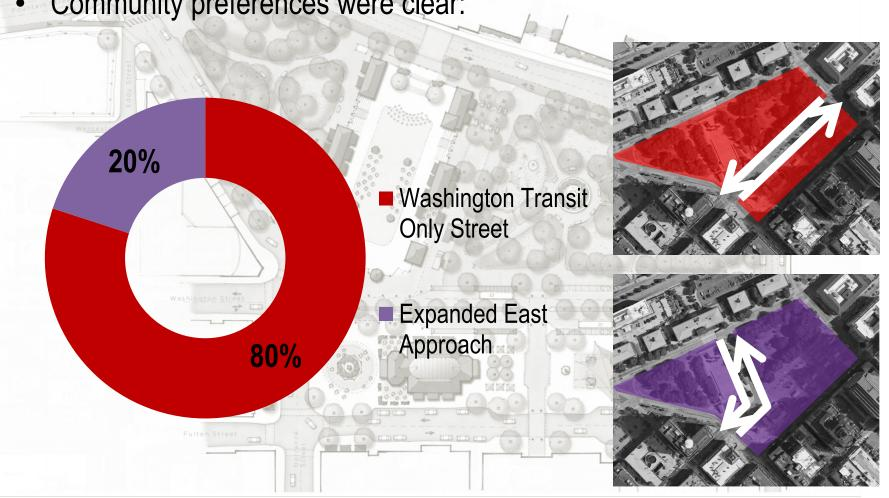
Background

Community provided input on four possible scenarios



Background

Community preferences were clear:



Background

August 2017:

City announced updated vision



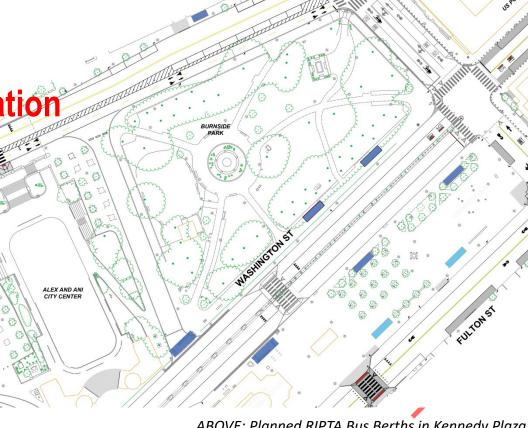


- -Bus Circulation
- -Vehicle Circulation
- -Pedestrian Safety
- -Bicycle Safety
- -Public Space

Bus Circulation

RIPTA Bus Stop Consolidation

- Terrace will be removed and consolidated onto Washington St (Except Berth X which will be relocated upon completion of Providence Intermodal Transit Center)
- All bus activity will be removed from East Approach and consolidated onto Washington Street
- 2 of 4 existing RIPTA stops on Fulton Street will be consolidated onto Washington Street (Working with RIPTA to consolidate remaining 2 onto Washington as well)

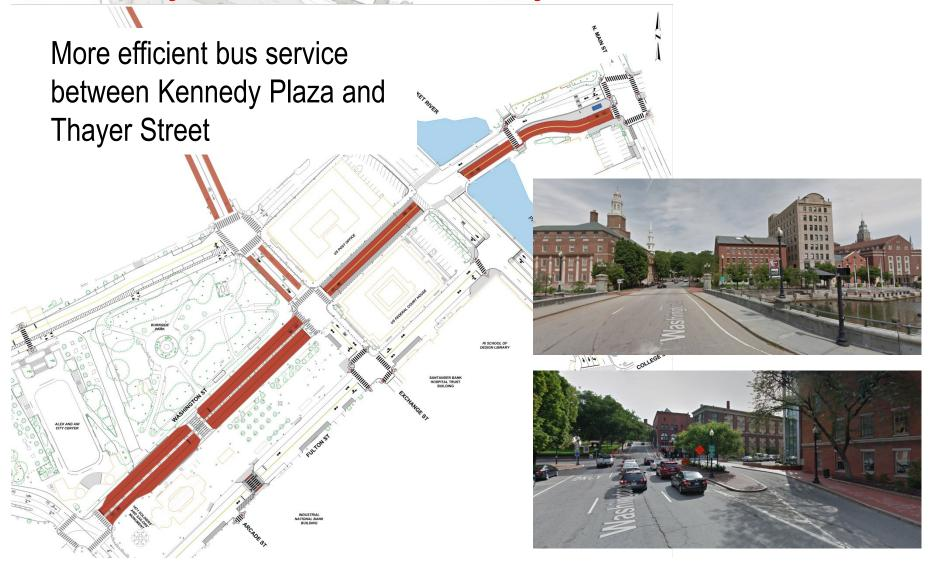


ABOVE: Planned RIPTA Bus Berths in Kennedy Plaza BELOW: Existing RIPTA Bus Berths in Kennedy Plaza



Bus Circulation

Bus Only Lanes between Kennedy Plaza and Bus Tunnel



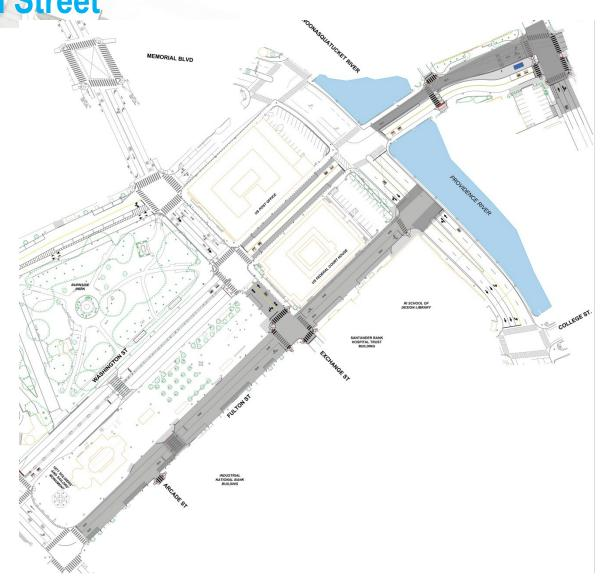






Vehicular Circulation

Two-Way Fulton Street

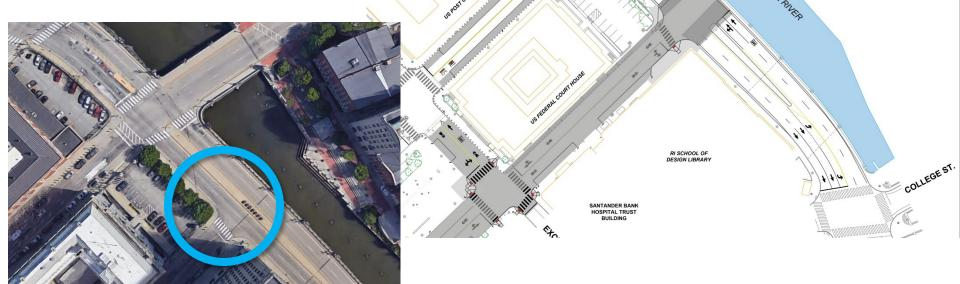


Vehicular Circulation

Memorial/Fulton Intersection Reconstruction

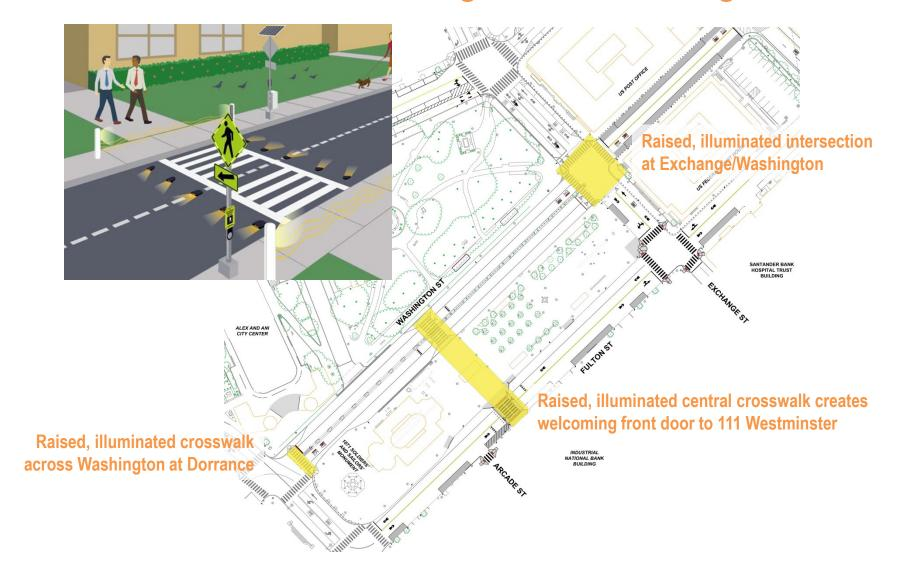
 Median break and new traffic light at Memorial/ Fulton

 Allow left turns from Memorial to Fulton and from Fulton to Memorial



Pedestrian Safety

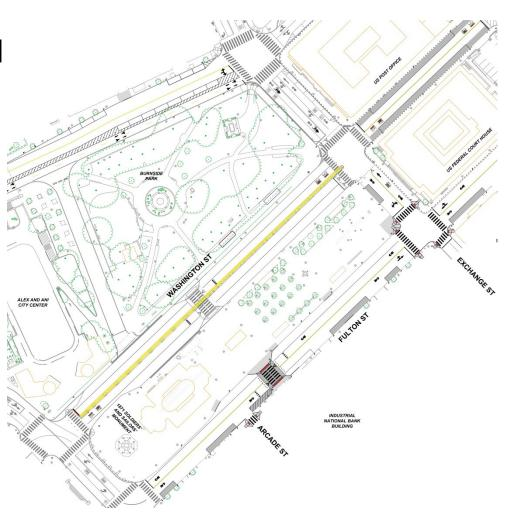
Raised, Illuminated Crossings across Washington & Fulton



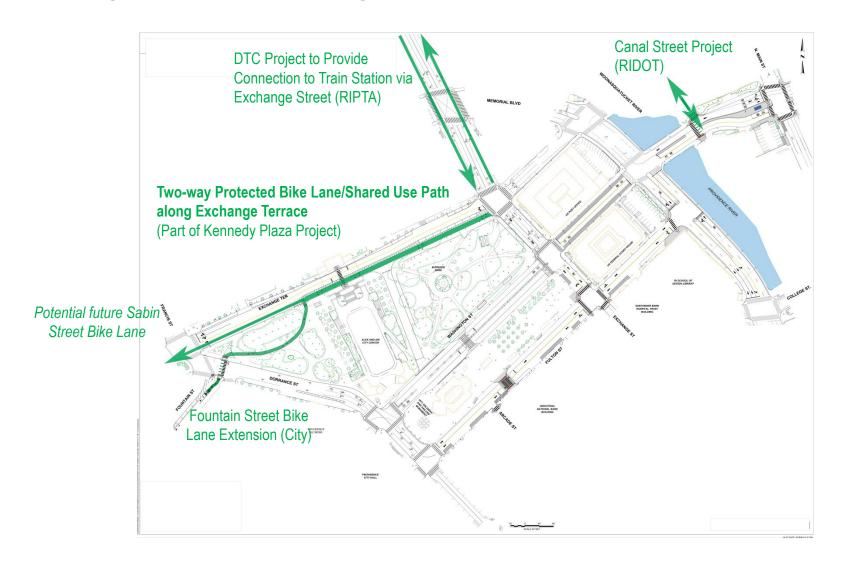
Pedestrian Safety

Enhanced Median along Washington Street

 Washington Street median will be extended and enhanced with ornate fencing and trees

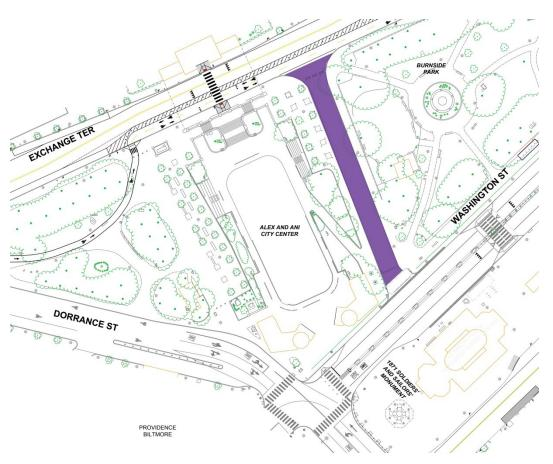


Bicycle Safety



Public Space:

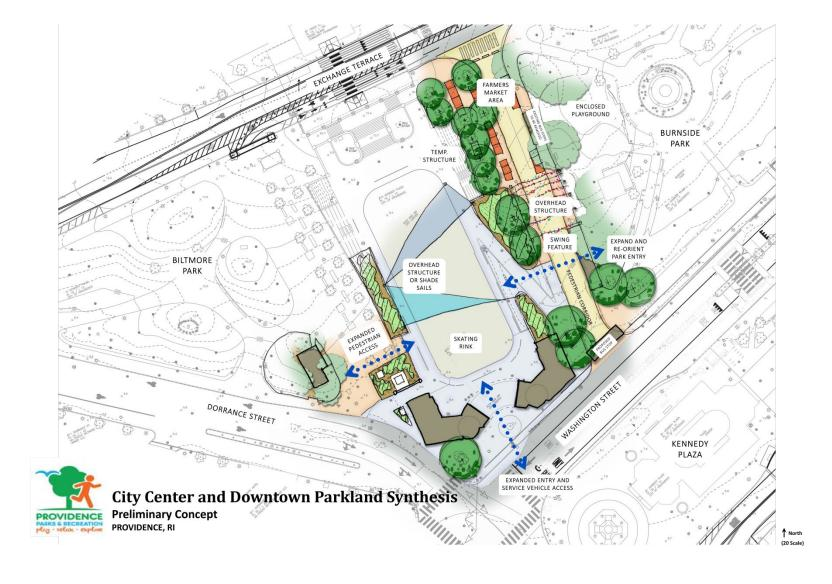
East Approach



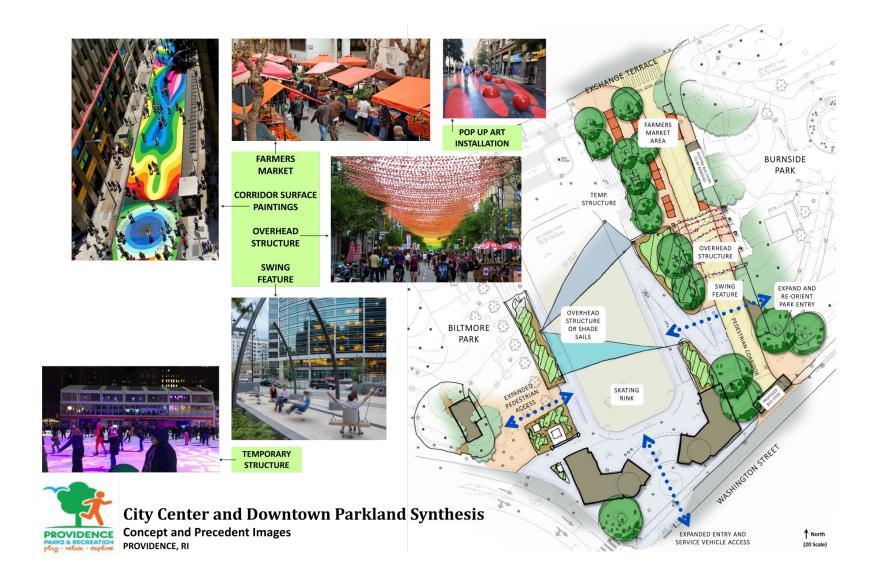
East Approach will be closed to all traffic to provide a better connection between Burnside Park and the Alex & Ani Skating Rink.



Public Space



Public Space





\$2,700,000 - RI State Transportation Improvement Program

\$500,000 - City of Providence Capital Improvement Program

Design and Construction Timeline

- Spring 2018: BETA Group, Inc. contracted for Design and Engineering Services
- November 2018: Design and engineering to be completed
- Winter 2018/2019: Construction goes out to bid
- Spring 2019: Construction contract awarded; construction begins



